Background information on the Northland Journeys and how you can use them.

# A GUIDE TO NORTHLAND JOURNEYS

## NorthlandInc

**Growing Northland's Economy** Kia tupu ai te ōhanga o Te Tai Tokerau ...





## INTO THE WIDE BLUE YON DER

The Poor Knights Islands

.....



### A GUIDE TO NORTHLAND JOURNEYS

# NORTHLAND JOURNEYS

## 1. What are the Northland Journeys

The Northland Journeys are a series of 10 half to full-day self-guided and mapped itineraries that help visitors discover more of the Northland region.

Sep 2023

### A GUIDE TO NORTHLAND JOURNEYS

Rather than reinventing the 800km Twin Coast Discovery Highway route, the Northland Journeys were designed as an overlay to offer visitors - ideally repeat visitors to the region - richer and easier journeys to enjoy (each being 50 to 150km in length) at a pace that results in a better sense of connection to our region.

OF OF SE



# ALL ABOUT ISLANDS

Bay of Islands



................

Between 2017 and 2021 10 Northland Journeys were developed in collaboration with local communities and shared with visitors through domestic marketing, working with media, the NorthlandNZ.com website, and international travel trade via trade shows and training events.

........





The Northland Journeys are updated annually to reflect the changes to visitor attractions and improve storytelling of the points of interest along each journey, ensuring these remain relevant and up to date for the visitor into the future.

Twin Coast Discovery Highway

# TE ARA - COAST TO COAST

**Ngawha Springs** 



.....

The content for the Northland Journeys has primarily been developed by local tourism, promotions, and community groups.

7

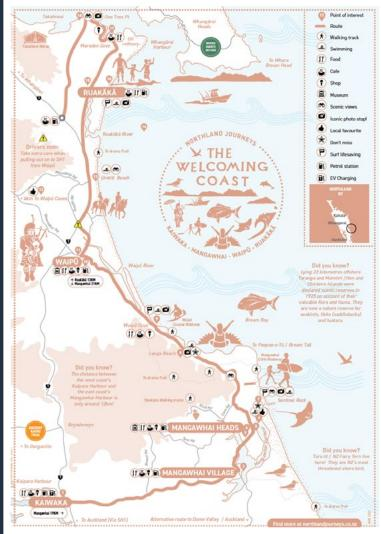
....

# THE WELCOMING COAST

Each journey is named and presented according to a theme that presents an invitation to the visitor and tells a themed story of that area, including local knowledge and tips.



**Bream Bay** 



gawhai harbour area is a cool place out and cool off, with its owift flowing that changes with the tide. There are opportunities here for swimming acting as well as hahing off the

ance to Mangawhai harbour is a ng place, with sentinel rock, the h with surf life saving, and a tidal Look for the famous 'Mangawhai I break on the south side of the mouth, From here set off on the hai Cliffs Walkway.

Seach Ir eyes on the road! This is a Ilar roadside beach, well-known Ig, swimming, its sandy beach and was. Langs is also the beginning / t of the Waipū Coastal Walkway.

serial wee clice of Northland is yee. Grab your surfboard, baach yee incares and for the kids from the offee from the cafe and hasd to the beck out the amazing local mural on closers. This is the other end of the satural Walkway. This walk, requires able level of fineses and agility, es sites, steps, ladders and rocks to is some wading through water so the high tide times.

Failte - A hundred thousand

of the local McLeods beers at the

th a look is the Waipū Museum. It interesting story of the Scottish nt of this local area. It'll give you

nderstanding of why there are all tish flags and tartan about!

rself away from that beautiful coast

zza Rarn

Unleash the kids and welcome back your

track, playground and great skatepark with rippable bowls. The nearby Mangawhai Golf Club welcomes visitors wanting a game with

a view

Factory.

inner child at the amazing Mangawhai Activity Zone. Facilities include picnic facilities, bike & walking tracks, multi sports court, pump

Wood Street is a vibrant wee street with a lot

going on, fuel up the car and then yourself at the cafes, bakery and restaurants and be

sure to check out the Mangawhai Opportunity

### Mus

s to Waldy Waippi is a character filled nt with a unique Scottish heritage ingrior. Waippi township offers great for a strul, explore the vincage shops No trip would be complete without Embrace fresh and local

We brew our own beer (McLeod's) here, make our own chocolates and wine, grow beautiful fresh vegetables and fruit, so take your time and discover and enjoy.

Captain Cook named the body of water betwee

Te Whara and Te Paepae-o-Tü, Bream Bay due to the abundance of Bream (Tämure / Snapper). See

those Islands out there that look like a Hen with

and Chicken (Marotiri) Islands, all of which are important nature reserves.

Ruakākā's name is linked to the bush parrot, the beautiful and often noisey kākā. The township has

a small shopping complex, including supermarket

and recreation centre. Down by the river is great for spotting birds and for fishing.

Ruakākā Beach is a continuation of the Uretiti and Waipū beaches that make up Bream Bay. It offers

beautiful swimming, surfing, sand castle building and during summer months surf life saving patrols

This is the home of local surfboard shaping legend

best boat launching facilities on Whangarei Harbour

Roger Hall and his surfline surfboards.

Marvel at the man made marina and canal

and boat charters run out of here.

sheltered swimming at high tide.

development, Marsden Cove, great for a look around with its cafe and shops. It has one of the

This harbourside location with iconic views of

põhutukawa, Whangärei Heads and the harbour

is a must see and photo stop especially when the pohutukawas are flowering in early summer. Great

her Chickens? They are called the Hen (Taranga)

Greet the morning sun Take some deep breaths and get that wonderful salty air in your lungs while you watch the sun rise out of Bream Bay and above the many offshore islands.

Scenic activities The gently curving bay and offshore islands make this one of New Zealand's most spectacular places for a beach swim, walk, horse trik or, for those keen on golf, the coastal courses at Mangawhai and Waipü are

the underworld at Waipo Caves, or one O.N. where it will for sun kisad beliefs. An bash we manageworld of glowworms, statactites (none that come down), statagamies (nones that come down), statagamies (nones that go ug) awaits. There is a cool walking track set in boascult karst tandscape, tarmland and regenerating native bush. About 12m (mor SH).

About 12km from SH1. Uretiti Beach Located on the coast in the middle of Bream Bay is the fabulous Uretiti beach. Famous for its stunning location and surnises, DOC camping, and surf beach activities. If either and togs aren't your beach thing you're in

luck as to the south is a naturalist area.

Points of interest were identified aligned with four key areas:

### Scenic/natural/photo stops

• Fun attractions and activities

Contemporary culture

(galleries, food and beverage, retail), and

• Heritage attractions and important sites.

## HEADLANDS AND HIDDEN HARBOURS

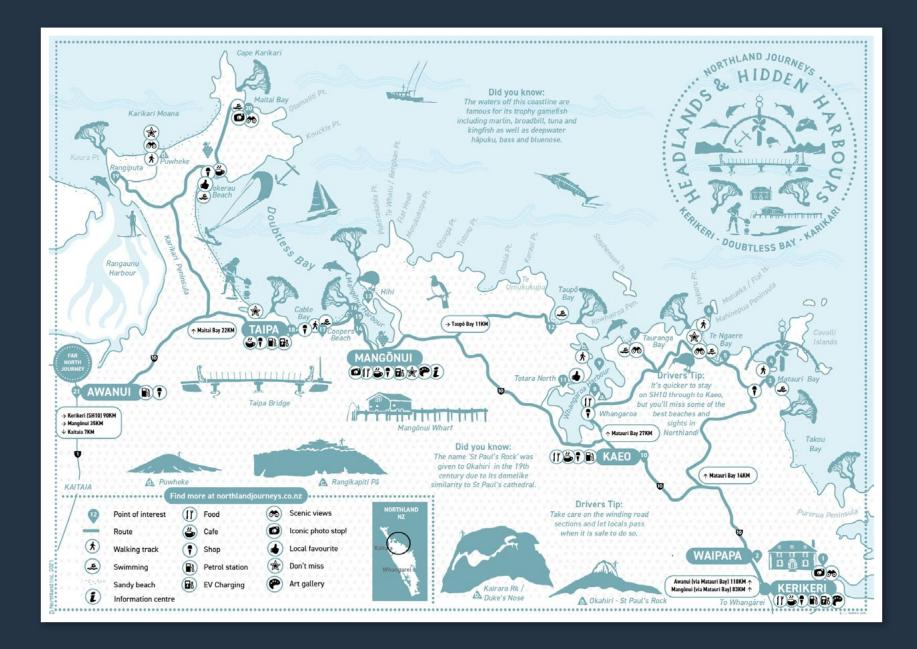


It is important the content for each Northland Journey remains authentic and relevant to its theme and maintains its sense of storytelling. Minimum requirements for points of interest on the designed journey maps include:

• The tourism activity/operation is open or available for visitors to enjoy 7 days a week, where possible (and most, if not all, of the year).

- The experience/offering relates well to visitors.
- The experience/offering is highly relevant to the overall theme of the Journey.
- •The experience/offering, and ideally the majority of points of interest enhance the authentic local story by being significant geographical, cultural, heritage, or story-based attractions, and not primarily commercial in nature.

Kaiaraara Rocks / The Duke's Nose



.....

# TE HIKU O TE IKA-A-MAUI



The intellectual property of the Northland Journeys remains with the working groups that created each journey, however, sharing of the stories, history, and information included in each journey can be done in good faith, in line with the purpose of sharing the Northland Journeys with visitors. Northland Inc facilitates the development of the Northland Journeys.

**Rarawa Beach** 

## TE HIKU O TE IKA-A-MAUI

A land of many names; The Far North, can do in Aotearoa New Zealand. It is also a land of many significant cultural, sacred and spiritual sites

For this reason all visitors must tread lightly and with respect. Then you may experiences on offer in this beautifully the sand, the feelings of space, freedom and endlessness - an underlying spiritual

Leave only footprints, please don't eat at sacred sites and take with you the knowledge of these local placenames: Te Oneroa-a-Tôhē / Ninety Mile Beach Te Rerenga Wairua / Cape Reinga Te Hiku o Te Ika-a-Mäul / The Far North

The southern end of Te Oneroa-a-Töhē / Ninety Mile Beach lies Shipwreck Bay and the reefs of Tauroa Point. This nook offers world class surfing and sheltered swimming and a simple campground.

The small settlement of Ahiparapara clings to the hills and dunes at the southern end of Te Oneroa-a-Töhē. Many holiday homes are located here and the fishing, surfing, swimming and walking make for a strong beach community vibe.

The largest town in the Far North has everything you need to stock up, for discovering the more remote areas of the north

To learn more about local stories, people and places of the north, stop off at Te Ahu museum, cafe and visitor centre. It'll help you understand and appreciate the places you'll visit here even more.

Lying at the junction of State Highways 1 and 10 and at the headwaters of the Rangaunu Harbour, this is a good place to fuel up for your adventures.

### This was once a old RNZAF airforce base during WWII and before that a Kauri swamp. Today it features a great local pub.

A special and iconic place, both used and treasured by many. The beach is of extreme importance to local people and needs to be respected at all times. Many cars have been claimed by the sea, so be sure to check the tides before venturing onto and along the beach. And if you want to know the exact length of the beach - it's 55 miles or 88km

long.

### A lovely little spot located on the hidden Rangaunu Harbour offering beach and harbour access with stunning white sands.

Nestled beside the beautiful Houhora Harbour, known for its fishing, boating, swimming and camping, Pukenui is a great destination in its own right. There are well stocked shops for far north travel essentials, like ice cream, sunscreen, bait, ice or insect repellent. Also check out the legendary pies and ice creams (did we mention ice creams already!)

Houhora Harbour / Wharf

Amazing experiences can be had by spending time at the Houhora Wharf. There's always something going on, it's like a natural aquarium, you never know what might swim by

Paradise found - again! Another amazing beach offering white sands, offshore islands, lagoons, snorkeling, swimming and surfing.

A beautiful white sandy beach with little stream making for a great swimming. kayaking, surfing, bird watching, fishing and picnicking destination. Also home to one of the five DOC campsites in the Far North.

A little community on the headwaters of the Parengarenga Harbour with a great local shop and iconic Ratana Church (get your camera ready!).

A rocky outcrop on a seemingly endless beach. The Bluff is a great spot to check out the wildlife and beachcomb the flotsam and jetsam along the beach.

You'll surely need some kai / food now, and you can find it here at Waitiki Landing, along with other essential supplies like gas, bait, fuel, ice.

Time seems to slow down in Te Hapua lying on the Paerengarenga Harbour which sometimes feels more like a Pacific atoll than NZ. Check out the wharf, Ratana church, and the beautiful Paerengarenga Harbour.

Kapowairua means 'catch my spirit' and its hard not to be moved by the beauty of the beach, the island, the over looking hill - Maungapiko, at Spirits Bay. Here you'll find great swimming, DOC camping and beach walks.

These giant sand dunes will blow your mind and will have you thinking you are in the Sahara Desert. But you won't find any camels here, hire boogie boards on site and get sliding instead. This is also the northern access point (4WD) to the magical Te Oneroa-a-Töhē / Ninety Mile Beach at low tide. Please drive safely and respect the stream, dune and beach environments.

......

You are in for a treat winding down into Tapotupotu Bay, this cute horseshoe beach contrasts with many vast open coastal spaces in the far north

The leaping place of the spirits is a departing place and also a meeting place of great oceans. You can't help but feel something incredibly special here. This is a sacred site so please avoid eating food here, and instead spend your time taking it all in.

### Must Dos

in some places here time seems to stand still, in other places it runs smoothly on 'Kaitaia Time'.

There are many stories to learn here, many significant cultural sites and many places to relax. The most important thing is to ensure you have enough time to relax and enjoy this special part of the world.

The campgrounds can get full, the fuel may run dry, shops maybe shut, the tide too high, Always be prepared and plan ahead on your Far North adventure to make sure you are not caught short.

You know you've been having Far North fun when there is sand in your hair, in your bed and in your sandwich!

Collaboration and cross-promotion of the Northland Journeys helps spread the benefits across the whole region by encouraging return visitation and longer stays. This provides the opportunity to combat seasonality and support

regional dispersal.

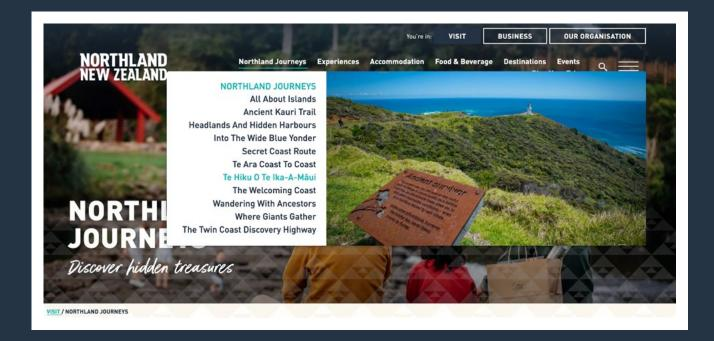
## Enjoy a more relaxed pace of life of the Far North,





# ANCIENT KAURI TRAIL

Tāne Mahuta



More information and the downloadable maps of the Northland Journeys are all available on the www.NorthlandNZ.com website. The URL:

www.northlandjourneys.co.nz will also take visitors directly to the Northland Journey page on the website.

....

. . . . . . . . . . . . . . . . . . .





NORTHLAND JOURNEYS

# WHERE GIANTS GATHER

Te Whara Track

.....

There are several graphical assets available to help you align your business with your local Northland Journey.

## WHERE GIANTS GATHER



.....



### Sample copy:

18

Journey deeper into the region by exploring the Twin Coast Discovery Highway touring route, and the complementary road and water-based Northland Journeys.

Each 50 – 150km journey will beckon you off the beaten track and onto roads less travelled, to discover the hidden gems, local favourites, and must-visit places, while telling the stories of our region and our people. Not to be hurried, each journey will deliver a half-to-full day of exploration, travelling the paths of our ancestors, along alluring coastal routes, and through spectacular natural landscapes.

Whether you live in Taitokerau Northland, have visited before, or are discovering the joys of the region for the first time, we know you'll find something special along the Northland Journeys.




Hokianga Harbour



## Ideas for incorporating the Northland Journeys into your marketing and sharing them with visitors include:

- Adding them to your brochures, local maps, and guides.
- Adding links to Northland Journeys in your welcome emails, especially if you are providing travel information and directions.
- Print them out for your compendiums or provide copies for your visitors to take on day trips.
- Link to the Northland Journeys on your website (links are preferable so the visitor is always directed to the most up-to-date version on NorthlandNZ.com).
- Order copies of the Te Tai Tokerau Northland Visitor Map which displays all of the Northland Journeys on a regional map.
- Coordinate with other local businesses or your local promotions groups to provide tear-off maps at key visitor sites such as information centres or popular cafes/restaurants.
- $\cdot$  Use the supporting assets such as the stamp, pin, or QR graphics in into decals for your windows, or integrate them into other visual displays you might have for visitors.

# THE SECRET COAST ROUTE



. . . . . . . . . . . . . . . . . .



## **2.** How to use the Northland Journeys



Flag



You are an important part of the Northland Journeys.

A range of assets have been developed for you to use, to help your business and community align with your local journey and the Northland Journeys.



**QR** Code

The more that these are used and seen, the more awareness of the Journeys is spread, bringing benefits to all!



LOURNE



Stamp

## NORTHLAND JOURNEYS

Banner

## Northland Journeys - Design Assets - Pins

..... A GUIDE TO NORTHLAND JOURNEYS



...



Sep 2023

### Northland Journeys - Design Assets - Stamps





....

......





Northland Journeys - Design Assets - Banners

## NORTHLAND JOURNEYS

ALL ABOUT ISLANDS WANDERING WITH ANCESTORS TE ARA - COAST TO COAST THE SECRET COAST ROUTE ANCIENT KAURI TRAIL WHERE GIANTS GATHER INTO THE WIDE BLUE YON DER THE WELCOMING COAST TE HIKU O TE IKA-A-MAUI HEADLANDS AND HIDDEN HARBOURS

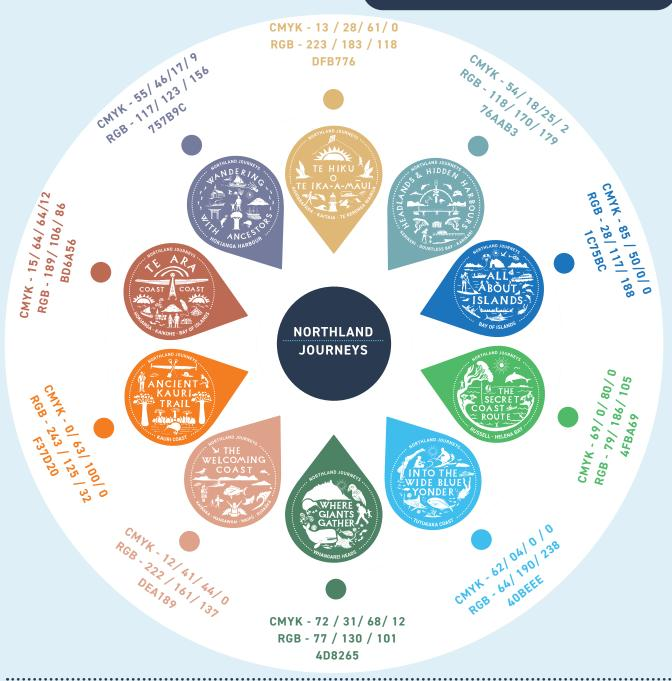






...

### Northland Journeys - Colour Values



Each Northland Journey has a distinct colour that is a part of it's identity. Keep colour use consistent by using this colour wheel and the associated colour values for each Journey.



### Align your business with the Northland Journeys by:

- Adding a Northland Journey Pin, Stamp, Button, Flag or Banner to your website.
- Embracing and using local Journey colours.
- Talking about the Northland Journeys with your customers.
- Using #NorthlandJourneys #JourneyName (eg #TheWelcomingCoast) in your social media posts.
- Printing out physical maps for your customers.
- Creating physical signage, stickers etc for business.
- Creating physical products like T-Shirts using the Northland Journeys design assets.
- Join the working group for your journey and provide feedback and updates.



**#NorthlandJourneys** 



### Align your local community with the Northland Journeys by:

- Encouraging local businesses to align themselves with the Northland Journeys.
- Creating physical wayfinding, gateway and welcoming signage using Northland Journey Maps and design assets to increase visitor experience.
- The Northland Journeys are a flexible platform, collectively think of innovative ways your community can leverage off these assets, murals, public artworks.




What not to do

The Northland Journeys are a community held asset. A lot of effort has gone into developing the Northland Journeys by many people. We ask that you respect this resource by using the Northland Journeys correctly, always thinking of the greater good, and portraying the content in a positive way. Do not use the Northland Journeys content or assets for commercial gain unless prior approval has been sought.



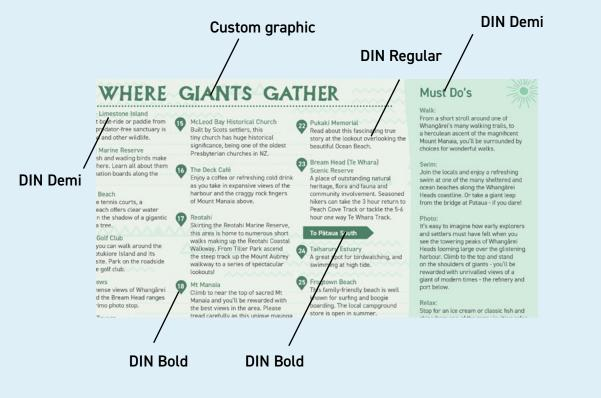
Do not change or modify the Northland Journeys Graphical Assets





Do not change or modify the Northland Journeys maps or content.

Like the Taitokerau Northland regional brand the Northland Journeys identity uses the DIN font family.



Use common sense, ensure clear space around graphical assets and that they are of a legible size.



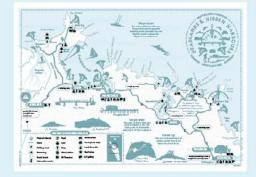




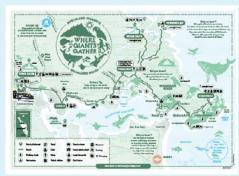


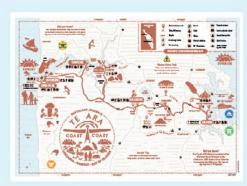
## Northland Journeys - Journey Maps

### 



....













......



We'd love for you to make use of these beautiful assets and share the Northland Journeys far and wide. If you have any questions or need help please contact us at tourism@northlandnz.com.

## NorthlandInc

**Growing Northland's Economy** Kia tupu ai te ōhanga o Te Tai Tokerau